

VICTOR HIKING TRAILS, INC.

85 East Main Street * Victor * New York * 14564-1397

June 26, 1997 Meeting Minutes

The meeting was called to order at 7:31 PM with 7 attending:

Dave Wright Chauncy Young

g Roberta Lockwood

Rich Freeman od John Francis

Jeff Hennick

Last Month's Minutes:

Approved as written.

Treasurer's Report:

As of May 31

Checking account1,018.55Savings account4,979.73Total5,998.28

Form 990 was filed with the IRS on May 15th.

Membership:

Welcome to our newest member: Susan Johnson, Allen's daughter.

Dropped 11 members due to lack of paying membership annual fee. One dropped due to moving. One new member. Nine members renewed. Still many members are in arrears. Currently have 129 household memberships.

Publicity:

Dave submitted information for our next hike to the local newspapers based on Jeff Hennick's research.

Maps have been going fast at town hall and library.

We need to order more brochures. Last order was in July for 2000 at a cost of \$377.85. Dave will call Amy to order 3000 on recycled paper.

Hang Around Victor Day on Sept. 6 will give us more exposure.

Education:

John Francis requested authorization to spend \$80.00 for pressure treated 4X4 posts for number locations at Monkey Run. Requested approved. John will purchase them at Victor Coal & Lumber and charge to our account.

Newsletter:

Deadline is Aug. 1. Larry will supply Amy with a picture of "Billy Goat".

Trailmaster's Report:

Carol received notice that we cannot have a trail in Bentley Woods. After several phone conversations with the Nature Conservancy, she found out the names of all of the property owners and asked them if they would sign a letter stating that they would not have any objection to a trail in Bentley Woods. All signed. When Carol returns from vacation, She will approach the Nature Conservancy again.

Trail Boss' Report:

ISTEA: Larry talked with Steve Beavis (DOT) regarding state bridge inspectors looking at the stone bridge over Irondequoit Creek. Larry told Steve that Sheldon Fisher has drawings of the bridge. Paul Van Scott is pursuing help from licensed engineers. Trail maintenance is going well. Brace Rd to Maple Ave is not on the schedule. Dave will trim the bushes on the sides. Dave and Troop 86 took care of Seneca Trail from firehouse 2 to Willowbrook last Tuesday. Meet at house 2 Thursday and go to Interchange Heights. Larry, Paul, Chauncy and Dave will check out what is needed for more boardwalks in the wetland section of the Seneca trail near the golf driving range on Route 251. Would like to start on a foundation for the proposed bridge over Great Brook. Dave knows that a scout from Troop 60 is interested in doing a project and has looked at Great Brook with Jim Daily.

Work session set for Sunday July 6 at 8:30 am to remove stones from Irondequoit at the bridge. Bring water shoes and rubber gloves. Meet on Fishers Road at the trail. Royal View Heights trail need to be kept clear.

Signs are still needed on Phillips Rd.

Last Hike:

15 hikers enjoyed a great morning tour of Monkey Run. John Francis led the hike. He was testing his new brochure for tree and fauna identification. The hike continued across the street to the dedication of the MaryFrances Blue Bird Haven. Many people attended. A large carved wooded statue and a bronze plaque were unveiled. Trail signs are needed. A neighboring scout from Troop 60 may be interested in doing a project there.

Old Business:

Nothing to report.

New Business:

Ontario Pathways has a new map and a schedule of hikes (copy attached). Ganondagan has a new brochure describing the building of their bark longhouse. The multi-use trail map for the greater Rochester region has been completed and distributed by the Genesee Transportation Council. Larry showed us pictures of his vacation out west.

Next Hike:

July 12- Hike Onanda Park on the west side of Canandaigua Lake. These trails feature views of streams and falls as well as the lake itself. Those wishing to extend the day may use the lakefront park for swimming and picnicking for \$1.00 per person. Car pool from the Town Hall, 9AM. Return around 12:30 PM.

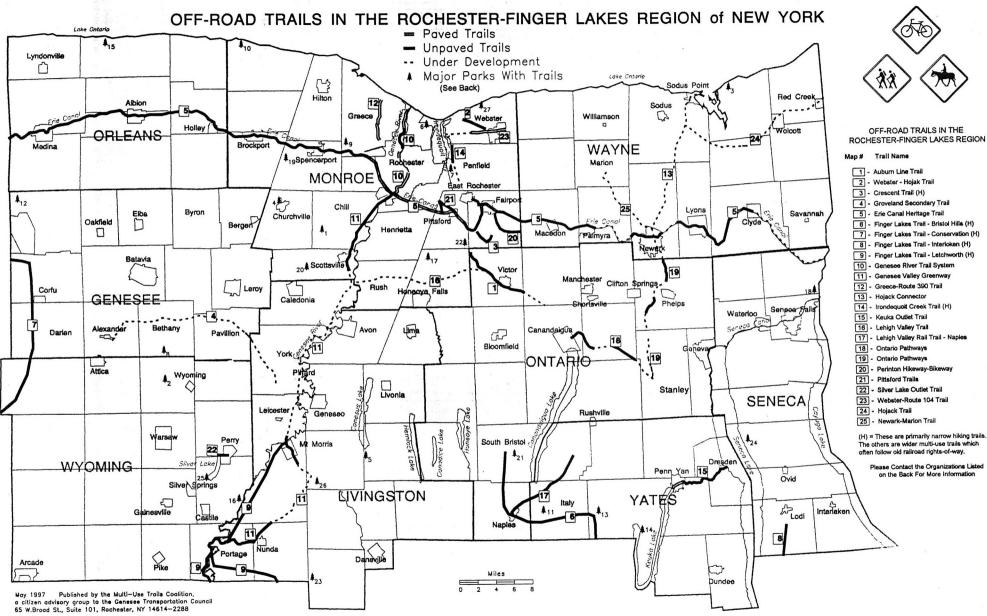
Next Meeting: July 24, 7:30PM at Town Hall.

Adjournment: 8:39PM

Notes taken by Roberta Lockwood Typed by David A. Wright

VHT CALENDAR

- July 12 Hike at Onanda Park, west side of Canandaigua Lake
- July 15 -Freeman's slide show of their Appalachian hike, at Valentown
- Aug. 9 Hike from Dresden to Penn Yan
- Sept. 6 Hang Around Victor Day
- Sept. 13 Hike Irondequoit Bay Park East
- Sept 26-28 -Hike the Adirondacks from Schroon Lake
- Oct. 11 Hike Stid Hill, Bristol Hills
- Nov. 8 Pittsford, Old Erie Canal/Auburn RR Loop
- Dec. 13 Hike Birdsong Trail at Mendon Ponds Park



1. Auburn Line Trail endpoints: Probst Road, Mertensia Road 8.3 miles length: surface. abandoned RR bed-cinder stone hiking, biking, skiing uses. contact: Victor Hiking Trails 85 East Main Street 9 Victor, NY 14564 (716) 924-7141 2. Webster-Hojack Trail endpoints: Drumm Road, North Ponds Park 2.5 miles length: abandoned RR bed-cinder, stone surface. hiking, biking, skiing IISes. contact. Friends of Webster Parks (716) 671-0258 3 Crescent Trail endpoints: Bushnell's Basin, Turk Hill Road length: 27 miles surface: unimproved, single-file pathway hiking, skiing uses: Crescent Trail Association contact. P.O. Box 1354 Fairport, NY 14450 (716) 223-5050 http://www.ggw.org/freenet/c/ctha 4. Groveland Secondary Trail endpoints: Tonawanda Creek in Genesee Co., Greigsville in Livingston Co. length: 20.8 miles surface: abandoned RR bed, coarse gravel, cinder limited while under development uses: contact: NYS Dept. Of Environmental Conservation 7291 Coon Road Bath, NY 14810 (607) 776-2165 5. Erie Canal Heritage Trail endpoints: Medina, Palmyra, Newark, Clyde 25 miles in Orleans Co., 39.6 miles in Monroe Co., and length: 37 miles in Wayne Co. (when completed) paved between Pittsford and Long Pond Road, paved in surface Fairport, stone dust or gravel elsewhere hiking, biking, skiing, skating uses: NYS Canal Corporation contact: P.O. Box 189 Albany, NY 12201-0189 (518) 436-2799, or 1-800-4CANALA 6. Finger Lakes Trail-Bristol Hills endpoints: Ontario County Park, Hi-Tor State Wildlife Management Area, Italy Hill State Forest length: 32.2 miles unimproved single-file pathway surface: uses: hiking, skiing Finger Lakes Trail Conference contact P.O. Box 18048 Rochester, NY 14618-0048 (716) 288-7191 fite@evenet.com maps are available at Eastern Mountain Sports

7. Finger Lakes Trail-Conservation

endpoints: Bear Rd. in Wyoming Co., Marble Rd. in Genesee Co. length: 24.4 miles surface: unimproved, single-file pathway hiking, skiing uses:

contact: same as #6 8. Finger Lakes Trail- Interloken endpoints: Parmenter Road, Seneca Road length. 2.1 miles surface: unimproved, single-file pathway uses' hiking, skiing contact. same as #6 Finger Lakes Trail-Letchworth endpoints: Genesee Valley Greenway in Mt. Morris, Camp Road in Wyoming Co., Smith Road in Livingston Co. length: Letchworth Trail 25.4 miles, main trail 17.7 miles surface: unimproved, single-file pathway hiking, skiing uses. contact: same as #6 10. Genesee River Trail System endpoints: Erie Canal, downtown, Turning Point Park length. southern section 3.4 miles, northern section 5.5 miles (when completed) surface. primarily asphalt, some stone uses: hiking, biking, skating contect. City of Rochester Parks, Recreation & Human Services 400 Dewey Avenue Rochester, NY 14613 (716) 428-6755 11. Genesee Valley Greenway endpoints: Genesee Valley Park, Portage length: approx. 50 miles surface abandoned RR cinder stone hiking, biking, skiing, snowmobiling uses: contact. Friends of the Greenway 16 Chapel Street Mt. Morris, NY (716) 658-2569 http://netacc.net/~fogvg 12. Greece-Rt. 390 Trail endpoints: Rt. 104, Lake Ontario State Parkway length. 47 miles surface: asphalt uses. hiking, biking, skating contact. Town of Greece Dept. Of Human Services 500 Maiden Lane Rochester, NY 14616 (716) 663-0200 13. Hojack Connector endpoints: Village of Newark, Sodus Point length: 18 miles surface. stone ballast uses: hiking Wayne County Planning Dept. contact: 9 Pearl Street Lyons, NY 14489 (315) 946-5919 14. Irondequoit Creek Trail endpoints: Empire Blvd., Ellison Park, Linden Road length: approx. 10 miles (when completed) surface. unimproved, single-file pathway uses: hiking, skiing contact: Town of Penfield Parks and Recreation 1985 Baird Road Penfield, NY 14526 (716) 377-8655

15. Keuka Outlet Trail endpoints: Village of Penn Yan, Village of Dresden length: approx. 6 miles surface cinder or dirt hiking, biking, horseback riding, snowmobiling uses: Yates County Chamber of Commerce contact. 2375 Rt 14A Penn Yan, NY 14527 (315) 536-3111 (800) 868-YATES 16. Lehigh Valley Trail endpoints: Genesee Valley Greenway, Auburn Trail length: 16 miles surface: abandoned RR, unimproved ----limited while under development contact Mendon Foundation P.O. Box 231 Mendon, NY 14506-0231 (716) 385-2330 17. Lehigh Valley Rail Trail-Naples endpoints: Rt. 21, Cayward Cross Road in Middlesex length: 6.5 miles surface: abandoned RR, cinder, grass, ballast uses. hiking, skiing Bob and Holly Elwell contact: 6974 Reservoir Road Naples, NY 14512 (716) 374-5554 18. Ontario Pathways endpoints: 200 Ontario St. in Canandaigua, Stanley length: 10.9 miles (when completed) surface: fine cinder hiking, biking, skiing, horseback riding lises' contact Ontario Pathways, Inc. P.O. Box 996 Canandaigua, NY 14424 (716) 394-7698 19. Ontario Pathways endpoints: Stanley, Rt. 96 in Phelps length: 11 miles surface fine cinder hiking, biking, skiing, horseback riding uses: contact: same as #18 20. Perinton Hikeway-Bikeway endpoints: Pannell Road, south bank of Erie Canal length: 4.5 miles surface: crushed stone uses. hiking, biking, skiing contact. Town of Perinton Director of Parks 1350 Turk Hill Road Fairport, NY 14450 (716) 223-5050 21. Pittsford Trails endpoints: seven different trails 10.8 miles (total) length: surface: single-track dirt or grass uses: hiking, some biking, skiing contact Town of Pittsford Dept. of Parks and Recreation 35 Lincoln Avenue Pittsford, NY 14534 (716) 248-6280

surface gravel 11000 hiking contact: Village of Perry (716) 237-2216 23. Webster-Route 104 Trail endpoints: Salt Road, Five Mile Line Road, Bay Road (1998) 5.8 miles (when completed) length: surface asphalt uses: hiking, biking, skating contact Town of Webster Parks, Recreation, & Community Services 985 Ehner Drive Webster, NY 14580 (716) 872-2911 24. Hojack Trail endpoints: Wallington, Red Creek length: 9 miles surface stone ballast, grass hiking, biking, snowmobiles uses: contact Wayne County Planning Department 9 Pearl Street Lyons, NY 14489 (315) 946-5919 25. Newark-Marion Trail endpoints: Newark Marion length: 8 miles surface: gravel, grass hiking, biking, skiing, snowmobiles

22. Silver Lake Outlet Trail

length:

uses:

contact:

same as #24

endpoints: Walker Road, Federal Street

less than 1 mile

Major Parks with Hiking Trails 1. Black Creek County Park 15. Lakeside Beach State Park 2. Carlton Hill State Multiple Use Area 16. Letchworth State Park 3. Chimney Bluffs State Park 17. Mendon Ponds County Park Churchville County Park 18. Montezuma Nat, Wildlife Refuge 5. Conesus Inlet State Wildlife Area 19. Northampton County Park 6. Durand Eastman County Park 20. Oatka Creek County Park 7. Ellison County Park 21. Ontario County Park 8. Genesee County Park and Forest 22. Powder Mills County Park 9. Greece Canal County Park 23. Rattlesnake Hill Wildlife Area 10. Hamlin Beach State Park 24. Sampson State Park 11. High Tor State Wildlife Area 25. Silver Lake State Park 12. Iroquois National Wildlife Refuge 26. Sonyea State Forest 13. Italy Hill State Forest 27. Webster Beach County Park 14. Keuka Lake State Park

This map is current as of April 1997. Permitted uses and trail conditions are subject to change without notice. Proper attire and safety equipment should be worn at all times. USE ANY TRAIL AT YOUR OWN RISK.



Eating the Weedies

This walk was so popular last summer, we've brought it back. Join us on a newly opened section of the rail trail as we learn how to identify and prepare wild edible plants. A sampling of prepared dishes will be presented for you to taste, all made with wild ingredients.

Walk leader is Karen Evans of Canandaigua. Karen has taught several classes on wild edibles through the FLCC Community Education Program. She is a certified Master Gardener through the Cornell Cooperative Extension and has her own business called "Bloomin' Edibles" that will help you create your very own beautiful and edible home landscaping.

Date and Time:	Sunday, July 13th, 9:00AM
Location:	Meet at Ontario Pathways parking area, Rt.96, Phelps. 1/4 mile east of
	Midlakes High School and Rt.488 intersection.
Length:	About 2 hours. One mile of slow easy walking.
Please:	Children under 12 should be accompanied by an adult. No pets, please.
More info:	Contact Ann McDonnell at 716-396-3455

Fireflies and Full Moon Walk

Did you know there are more than 125 species of fireflies in the United States? On any summer evening you may be able to spot at least five different species, each flashing a different "language." Join us for a magical evening on the rail trail in Orleans as we look for fireflies under the light of a full moon. Fred Bertram will lead the walk as he entertains and teaches at the same time.

Fred Bertram is a self-taught naturalist and nature artist. He is a past president of the Eaton Birding Society and currently serves on the boards of the Finger Lakes Land Trust and Ontario Pathways. Fred writes the Finger Lakes Bird Watch column for the Finger Lakes Times. He is an artisan at McKenzie-Childs in Aurora, NY and lives in Geneva.

Date and Time:	Saturday evening, July 19, 1997 at 9:00PM
Location:	Meet at the Orleans Water Tower (the "Town Pump') at the intersection of
	Co. Rd. 23 and Waddell Rd.
Length:	1 hour and 1 mile of very easy walking.
Please:	Children under 12 should be accompanied by an adult. No pets, please.
More Info:	Fred Bertram at 315-781-0465 or Ann McDonnell at 716-396-3455

Creekside Walk and Picnic Lunch

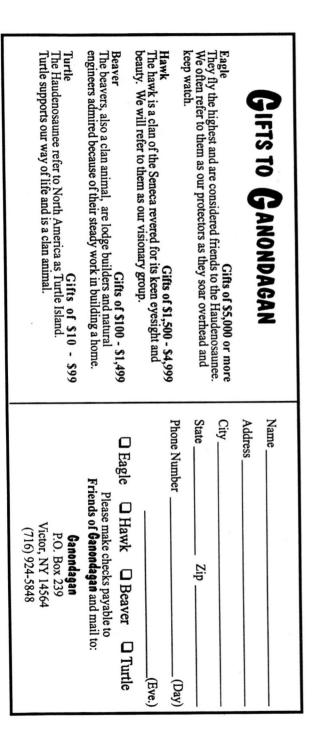
An easy walk along the newly opened section of the rail trail. This walk is especially geared toward children. Kids will have a chance to get their feet wet exploring the creek. Bring a small backpack with your bag lunch, a pair of old sneakers you can get wet and an empty plastic bag. There will be a carpool leaving Canandaigua at 10:30AM from the Ontario County Courthouse rear parking lot. Walk leader will be Betsy Russell, Ontario Pathways president. Date and Time: Sunday, August 17th, 11:00AM-1:00PM.

Date and time.	Sunday, August IIIII, 11.00Am-1.001 m.
Location:	Ontario Pathways parking area, Rt. 96, Phelps. 1/4 mile east of Midlakes
	High School and Rt.488 intersection.
Length:	2 hours with about 1 mile of walking.
Please:	Children under 12 should be accompanied by an adult. No pets, please.
More Info:	Betsy Russell at 716-394-7968

Hiking the Auburn Railroad Trail

Join Ontario Pathways as we visit a trail in Victor, NY that used to be part of the Auburn Railroad Line running between Canandaigua and Rochester. The Victor Hiking Trails organization, based in Victor, has been creating foottrails in the village and town of Victor for the past 5 years. The old Auburn Line has become part of that trail system. You will learn a little about the history of this line and you will also receive maps of all the trails in Victor so you can come back at your leisure and enjoy each one of them.

Hike leader TBA.		
Date and Time:	Saturday, September 6, 1997 at 9:00AM.	
Location:	Meet at the far end of Mickey Finn's (restaurant) parking lot off Maple Ave. in Victor right	
	across the street from Victor Insulators.	
Length:	About 4 miles round trip. About 2 hrs. of easy to intermediate walking.	
Please:	Children under 12 should be accompanied by an adult. No pets, please.	
More Info:	Ann McDonnell at 716-394-7968	





The Friends of Ganondagan, Inc. is the not-for-profit organization which supports the many activities Ganondagan provides throughout its season from mid-May until the end of October. The Friends were incorporated in 1989. Its membership is made up of Native and non-Native people who are a part of the fastest growing Friends organization in the New York State Historic Site system. Since 1987 over 150,000 people have visited the site with attendance quadrupling in the last five years.



New York State Office of Parks, Recreation and Historic Preservation 1488 Victor-Holcomb Road Victor, NY 14564

716-924-5848

The Friends of **GANONDAGAN** State Historic Site



BARK LONGHOUSE

Do you know there is an ancient Seneca Indian town in your neighborhood... and the people who lived there were key players in the North American fur trade?

If you answered "yes" then you are one of the few. If you or those you know answered "no," your response is one of the reasons why we need help getting the word out about this Seneca Town.

That town is Ganondagan, today a New York State Historic Site located in Victor, New York.

What is Ganondagan State Historic Site?

In 1964, Ganondagan was designated a National Historic Landmark; in 1966, it was listed on the National Register of Historic Places. It is the only New York State Historic Site dedicated to a Native American theme, part of the New York State Office of Parks, Recreation, and Historic Preservation located in the Finger Lakes Region.


Heritage Tourism

The Finger Lakes Region of New York State is a major tourist destination. Ganondagan State Historic Site is the only Native American heritage tourism attraction in the area. With the Bark Longhouse, it is destined to bring many more visitors to our region. When completed it will present and preserve an accurate portrayal of Native Americans during the fur trade era as it existed over one hundred years prior to the founding of the United States.

The interpretive programs presented at the site enhance the unit on the Iroquois Confederacy which all area school children study in the fourth and seventh grades.

The Project .

A Seneca Bark Longhouse of the type people lived in over three hundred years ago is being constructed there now. A piece of this town is being brought to life to teach your children and the community about the history of Native Americans indigenous to this area for thousands of years.



The folks at Ganondagan started the construction of an authentic, full scale, seventeenth century Bark Longhouse in April 1997; and it is scheduled to be completed by the Fall of 1998.

We are completely furnishing the interior as it was when Seneca people lived in a home of this type. A television documentary is being created to tell the story of the construction and its impact on our community.

The total project cost is \$364,000 of which, \$125,000 has been secured already for the construction of the Bark Longhouse. We must raise a matching amount of \$125,000 plus funding for the documentary of \$72,500 and the interior furnishings of \$41,500. The distinguished Ancient Lifeways Institute of Michael, Illinois has been contracted to build the Bark Longhouse. This field school of Native American life and culture has constructed numerous traditional Native structures around the United States.

Ganondagan's Bark Longhouse will be the only one based on an actual 17th century Seneca home. It will be 65' long 20' wide and 20' wide high with four hearths, and two entrances.

Entering the Bark Longhouse will be a step into the past. Inside, handmade items including clothing made from moose hide, pottery, lacrosse sticks, dolls and foods will remind you of a life lived in harmony with the natural world.

European trade items, including a musket, cloth, blankets, iron tools and German stoneware will illustrate the results of fur trading three hundred years ago. Visitors will see, touch, and smell the life of this community's first inhabitants, the hardy Seneca people.

